Five County Association of Governments

1070 West 1600 South, Building B St. George, Utah 84770

Fax (435) 673-3540



Post Office Box 1550 St. George, Utah 84771

Office (435) 673-3548

STEERING COMMITTEE REVIEW

AREAWIDE CLEARINGHOUSE REVIEWS FOR PLANNING DISTRICT V

RECOMMENDATION - Supportive

June 10, 2020

1. Range Improvement Project (RIP) 839 — Hamlin Valley Fuels Reduction, SITLA Project # RDCC 74183

Sponsor: Utah School & Institutional Trust Lands Administration (SITLA) Note: The lead agency for the project is Utah Forestry, Fire, & State Lands (FF&SL)

Description: It is proposed to remove about 320 acres of thick younger pinyon and juniper trees. The site will be seeded with perennial grasses and forbs which are less likely to carry a fire. This project will connect to an existing firebreak increasing its effectiveness. The removal method is chaining.

> Project should reduce the chances of catastrophic wildfires. May possibly result in smaller wildfires.

> > Funding: Amount Agency Project # N/A SITLA 72583

Notice of this project was received by the AOG on 05/20/2020


COMMENTS:

Iron County was contacted regarding this proposed fuels reduction project in the Hamlin Valley area. Iron County indicated that they support the proposed project to reduce fuel loads in this area to protect from large-scale catastrophic wildfires. Iron County understands that this project will tie into other existing projects and help expand the fire buffer, and result in better range management

RECOMMENDATION TO STEERING COMMITTEE:

Staff recommends that the Steering Committee support this SITLA initiated project.

BEAVER	GARFIELD	IRON	KANE	WASHINGTON



Governor

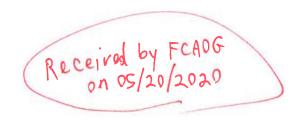
Spencer J. Cox Lieutenant Governor

David Ure

State of Utah School & Institutional Trust Lands Administration

2031 South Industrial Park Road Richfield, UT 84701 435-896-2559 435-896-0349 (Fax) www.trustlands.utah.gov

Director



May 12, 2020

Five County Association of Governments 1070 West 1600 /South Building B St. George, UT 84770

> RE: Range Improvement Project (RIP) 839 - Hamlin Valley Fuels Reduction,

RDCC 74183

Dear Executive Director:

This letter is to inform you that the School and Institutional Trust Lands Administration (SITLA) has recently submitted a Range Improvement Project (RIP #839) proposal to the RDCC registry which is located within your Association of Governments jurisdiction.

Enclosed please find a map and the general information regarding the project proposal. This can also be found in the RDCC Project Management System.

Review this information at your convenience, and if you should you have any questions please call me at 435-896-2559

Sincerely

Scott Chamberlain

Renewable Resource Specialist

SC;wc

Enclosed: RDCC project submission

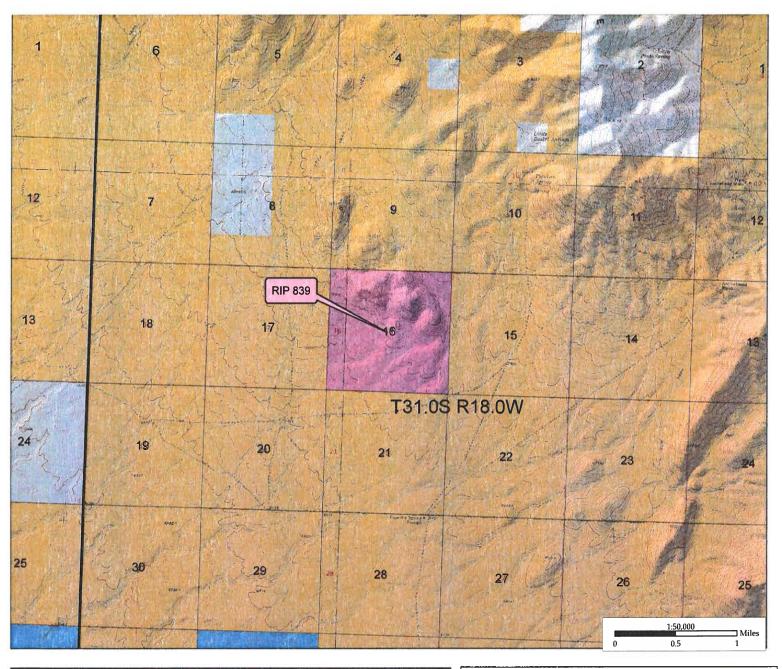
Map




Project #74183 Close Key Info: Sponsor: School and Institutional Trust Lands Administration Title of Action: Hamlin Valley Fuels Reduction (RIP 839) Project Start Date: 09/07/2020 Location: T31S, R18W, SECTION 16 Location/Supplemental Attachment: RIP 839.pdf Counties: Iron Has local government been contacted? Yes Date Local Government was Contacted: 05/12/2020 Acquisition: No Date of Acquisition: N/A Have the state representative and state senator been contacted? No Project abstract: I is proposed to remove about 320 acres of thick younger pinyon and juniper trees. The site will be seeded with perennial grasses and forbs which are less likely to carry a fire. This project will connect to an existing firebreak increasing its effectiveness. The removal method is chaining. Local government's response? None yet How is the local government(s) likely to be impacted? Project should reduce the chances of catastrophic wildfires. Possible significant impacts likely to occur: Possibly smaller wildfires. Consistency Review No Consistency Review Document Record of Decision -No Record of Decision Document State Comments -No State Comments

The lead agency for the project is Utah Forestry, Fire, & State Lands (FF&SL).

Admin Notes





Range Improvement Project No. 839 T 31 S, R 18 W, SLB&M, Scholl (WITHIN) from County Bureau of Land Management Bureau of Land Management Bureau of Reclamation Bureau of Recla

Data represented on this map is for REFERENCE USE ONLY and is not suitable for legal, engineering, or surveying purposes.

Users of this information should review or consult the primary data and information sources to ascertain the usability of the information. SITLA provides this data in good faith and shall in no event be liable for any incorrect results, or any special, indirect or consequential damages to any party, arising out of or in connection with the use or the inability to use the data horson.

Land particls, leave boundaries and associated SITLA data layers may have been adjusted to allow for visual "best fit." The Surface Ownership Land Status data (if present) are maintained by SITLA to reflect current insist land status and surface ownership. Laks, rever, streams, highways, mads, county and vate boundaries are distributed by the Ulah Austonated Georgraphia: Reference Center and/or other sources as specified. Contour times (if present) were generated from USCS-10 motor DFM.

Please Note: While SITI A seeks to verify data for accuracy and content, discrepancies may exist within the data. Acquiring the most updated SITI A ownership GIS data may require contacting the GIS said drively 801-538-5100 or TI A-GIS#utah gov. The SITI A-GIS#ortanet welcomes your comments and concern spraging the data and will attempt to resolve issues as they are brought to our attention. Color Aerial Photo (Google Imagery - 6 inch High Resolution).