Other Business Arrangement (ML 54438-OBA)

Mancos B Exploration Project Uintah County, Utah Anschutz Exploration Company

Rachel Boyack-Lease Manager



110°0'0"W 108°0'0"W Uinta Uplift Uinta Basin 40°0'0"N• White River modern extent of Mancos B Uplift Piceance Basin **Book Cliffs** outcrop Grand 39°0'0"N-Green Uncompangre Uplift 109°0'0"W 111°0'0"W 110°0'0"W 108°0'0"W UTAH ICOLORADO Prairie Canyor "Mancos

Blue Gate Shale

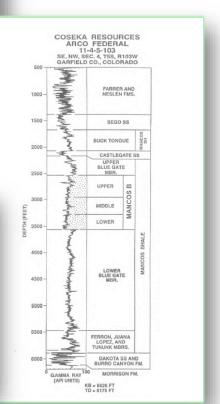
marine mudstone organic-rich marine mudstone

fluvial sandstone terrestrial deposits

heterolithic marine sandstone

ML 54438 OBA Uintah County

Geologic Overview

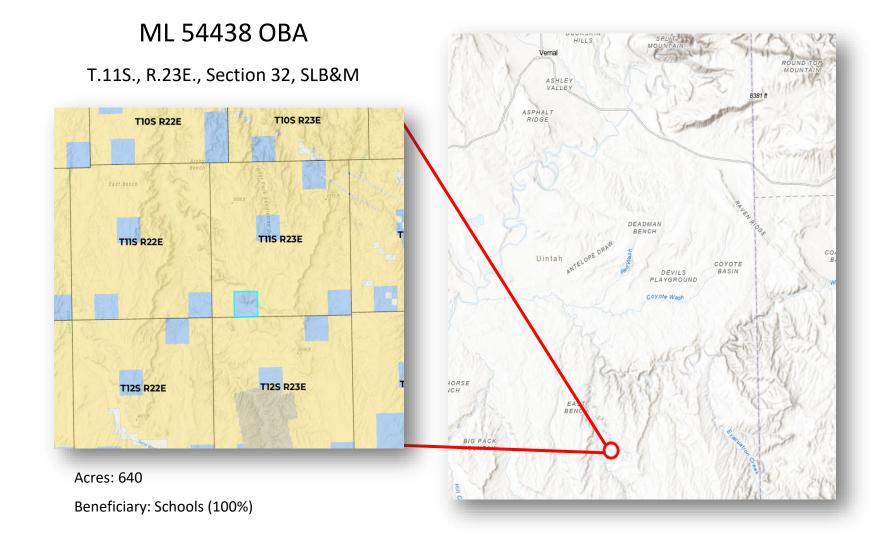


Manco B is composed of interbedded sandstone and mudstone encased by the Manco Shale.
Range.

Mancos B wells completed to the north have produced high initial production results of over 50,000 bbls of oil in their first year.

There are potentially three other intervals in the area that could be equally successful in the area for high oil production.

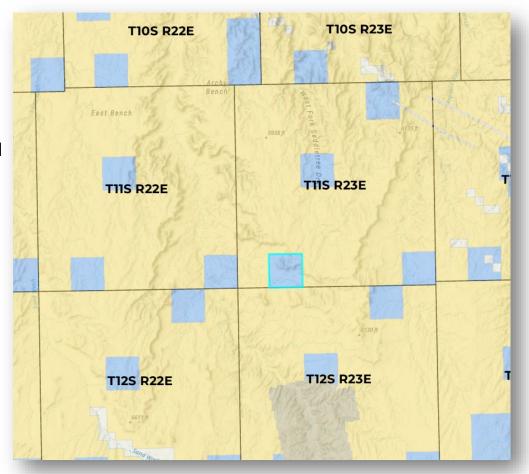
For more information check Tyler's report on our website: Geologic Characterization and Production Potential of the Mancos B Interval, Eastern Ulinta Basin. Utah



ML 54438 OBA Proposal

Work Commitment

- ☐ Best efforts to permit and drill a well that will include Section 32
- ☐ Lease committed to the Canvas Unit
- Bonus Payment
 - □ \$67,600 (\$90.00/acre)
- \$2.00/acre annual rental
- 3-Year Lease Term
- 16.67% Royalty





Anschutz is a diligent operator and has already successfully drilled two similar wells in the area.

If the well is drilled, TLA be withing a Participating Area within the Chess Unit.

A well could be drilled on our acreage in less than 3 years.

The Lease will be committed to the unit and be considered in Anschutz drilling schedule for future wells.

This OBA proposal was reviewed by the Energy & Minerals Committee.

The Energy & Minerals group requests the Board approve the ML 54438 OBA

Questions?

Thank You

Rachel Boyack – Lease Manager

